

### KITTITAS COUNTY COMMUNITY DEVELOPMENT SERVICES

411 N. Ruby St., Suite 2, Ellensburg, WA 98926 CDS@CO.KITTITAS.WA.US Office (509) 962-7506

"Building Partnerships - Building Communities"

December 4, 2014

J.P Roan 13991 Reecer Creek Rd Ellensburg, WA 98926

RE: Roan Parcel Combination (CB-14-00013)

Dear Mr. Roan,

Kittitas County Community Development Services has reviewed the proposed combination application and hereby grants **final approval** to the referenced application. Pursuant to Kittitas County Subdivision Code Chapter 16, Please note the following items that must be completed to complete the process:

- 1. Please refer to the attached Kittitas County Public Works Memo for additional information.
- 2. Please be advised that once two parcels have been combined, they cannot be separated again.
- 3. Final packet will be submitted by Community Development Services to the Kittitas County Assessor's Office to finalize the boundary line adjustment.

If you have any further questions, please feel free to contact me at (509) 962-7079.

Sincerely,

Kaycee Hathaway
Staff Planner

9.		Existing and Proposed Lot Information:		
		Original Parcel Numbers & Acreage	New Acreage (1 parcel number per line)	
	,	19126 Idot.60cres 1058234 2.5 acres	(Survey Vol, Pg)	
		Applicant is:Owner 💥Purchase	RLESSEEOTHER	
		AUTHORI	ZATION	
10.	Application is hereby made for permit(s) to authorize the activities described herein. I certify that I am familiar with the information contained in this application, and that to the best of my knowledge and belief such information is true, complete, and accurate. I further certify that I possess the authority to undertake the proposed activities. I hereby grant to the agencies to which this application is made, the right to enter the above-described location to inspect the proposed and or completed work. All correspondence and notices will be transmitted to the Land Owner of Record and copies sent to the authorized agent or contact person, as applicable.			
	Signature of Authorized Agent: Date: (REQUIRED if indicated on application)			
Sig	Signature of Land Owner of Record (Required for application submittal):  X    Company   1/-21-2014			
<b>x</b> _				
Treasurer's Office Review  Tax Status: PD IN FULL 2014 By: Omc Fadden Date: 12/4/2014  Kittitas County Treasurer's Office				
(x) This	Pa	ircel combination meets to	e requirements of ECC CHILO.	
Final App	YOVA	l Datl: December 4, 2014	By: Kaylee Hathoway.	

### **Kaycee Hathaway**

From: Christina Wollman

Sent: Tuesday, December 02, 2014 11:54 AM

**To:** Kaycee Hathaway

**Subject:** RE: CB-14-00013 Raon: Notice to Agencies

Hi Kaycee,

Public Works has no comment on the proposed combination.

Christina Wollman, AICP CFM

Planner III | Floodplain Manager [p] 509.962.7051 | [f] 509.962.7663

From: Kaycee Hathaway

Sent: Tuesday, December 02, 2014 11:23 AM

To: Christina Wollman

Subject: CB-14-00013 Raon: Notice to Agencies

Hello,

### CB-14-00013 Raon

Please review the above application and comment.

Thank you,

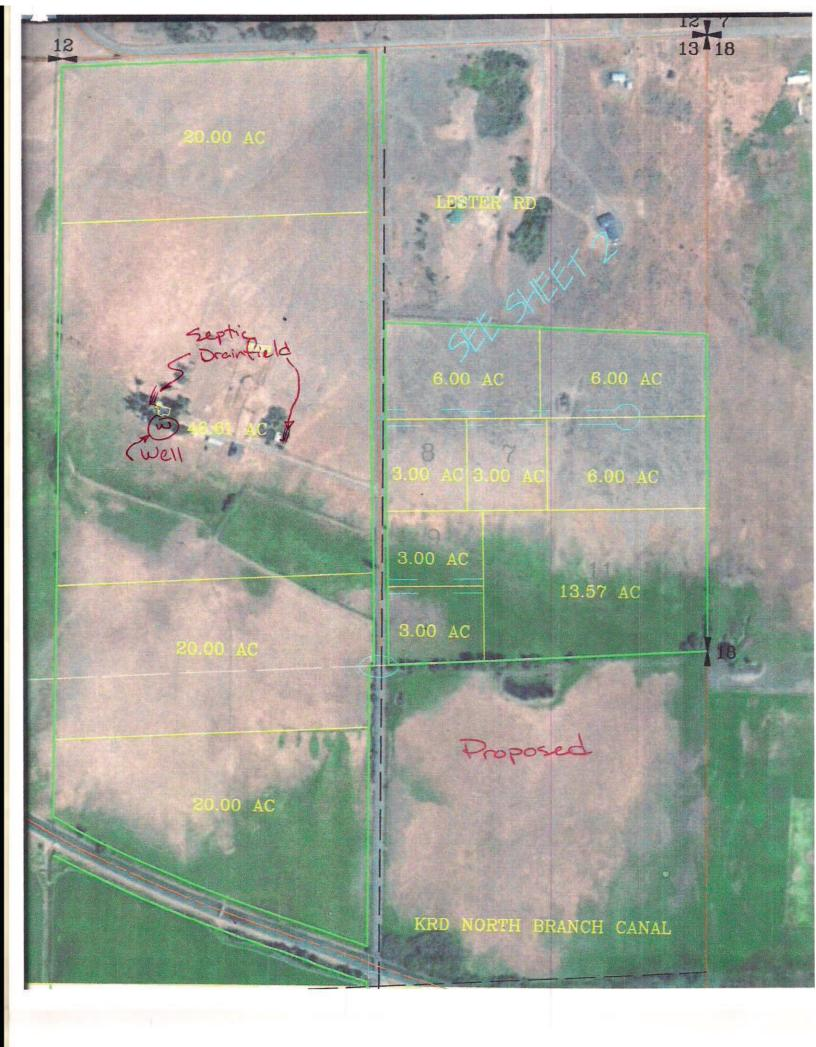
Kaycee K Hathaway Kittitas County Community Development Services/ Planner I

Phone: (509) 962-7079

Email: kaycee.hathaway@co.kittitas.wa.us

Notice: All email sent to this address will be received by the Kittitas County email system and may be subject to public disclosure under Chapter 42.56 RCW and to archiving and review.

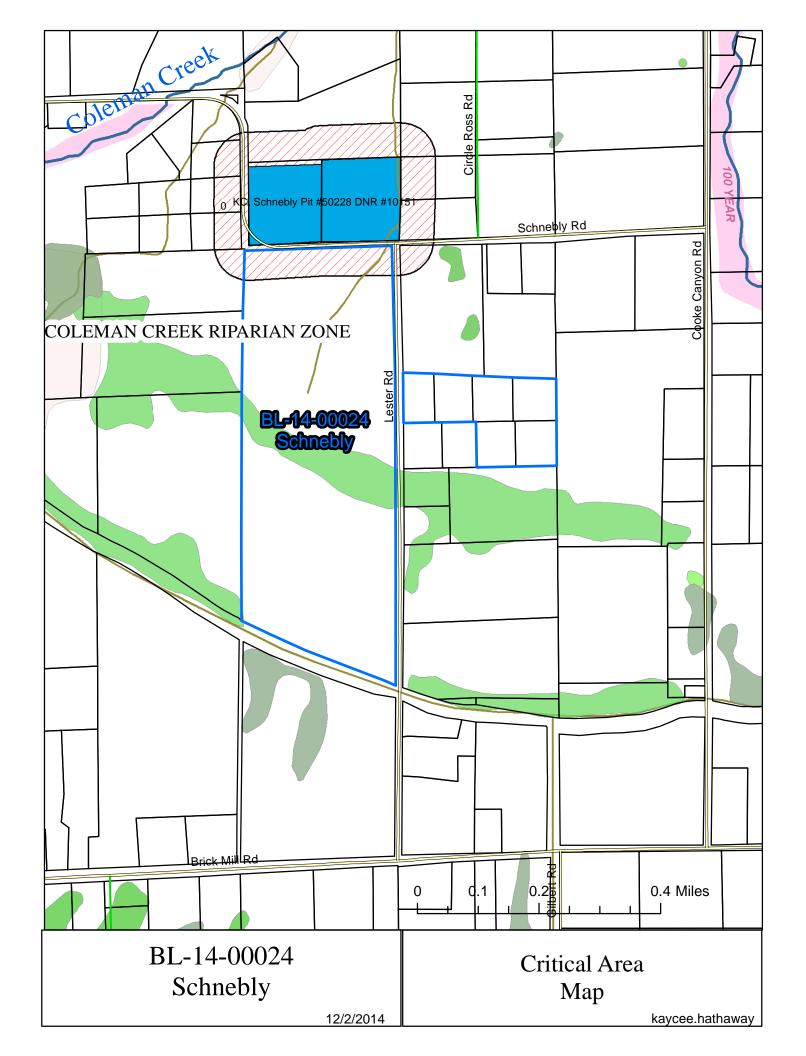
message id: 38eb45916c6dcbdac24bb8719d004a14



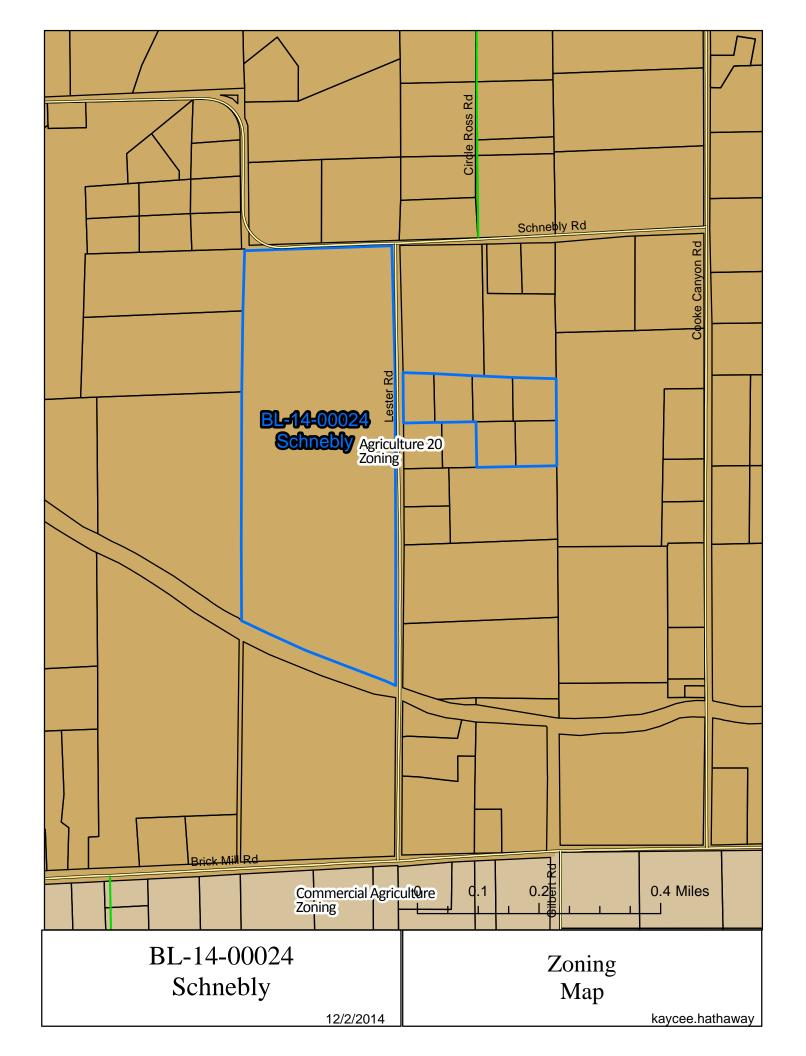
# Critical Areas Checklist

Tuesday, December 02, 2014 Application File Number BL-14-00024 м Planner Kaycee Hathaway ✓ No □ Yes Is SEPA required ☐ Yes ✓ No Is Parcel History required? What is the Zoning? Agriculture 20 H<sub>/</sub>  $\square$  No ✓ Yes Is Project inside a Fire District? If so, which one? Fire District 2 ✓ Yes  $\square$  No Is the project inside an Irrigation District? If so, which one? KRD □ Yes ✓ No Does project have Irrigation Approval? Which School District? Ellensburg ✓ No ☐ Yes Is the project inside a UGA? If so which one? ✓ No ☐ Yes Is there FIRM floodplain on the project's parcel? If so which zone? What is the FIRM Panel Number? ✓ No  $\square$  Yes Is the Project parcel in the Floodway? ✓ No If so what is the Water Body? What is the designation? ✓ Yes  $\square$  No Does the project parcel contain a Classified Stream? If so what is the Classification? Type 9- Unkown ✓ Yes Does the project parcel contain a wetland? Freshwater Emergent Wetland If so what type is it? ✓ No □ Yes Does the project parcel intersect a PHS designation? If so, what is the Site Name? Is there hazardous slope in the project parcel?  $\square$  Yes ✓ No If so, what type?

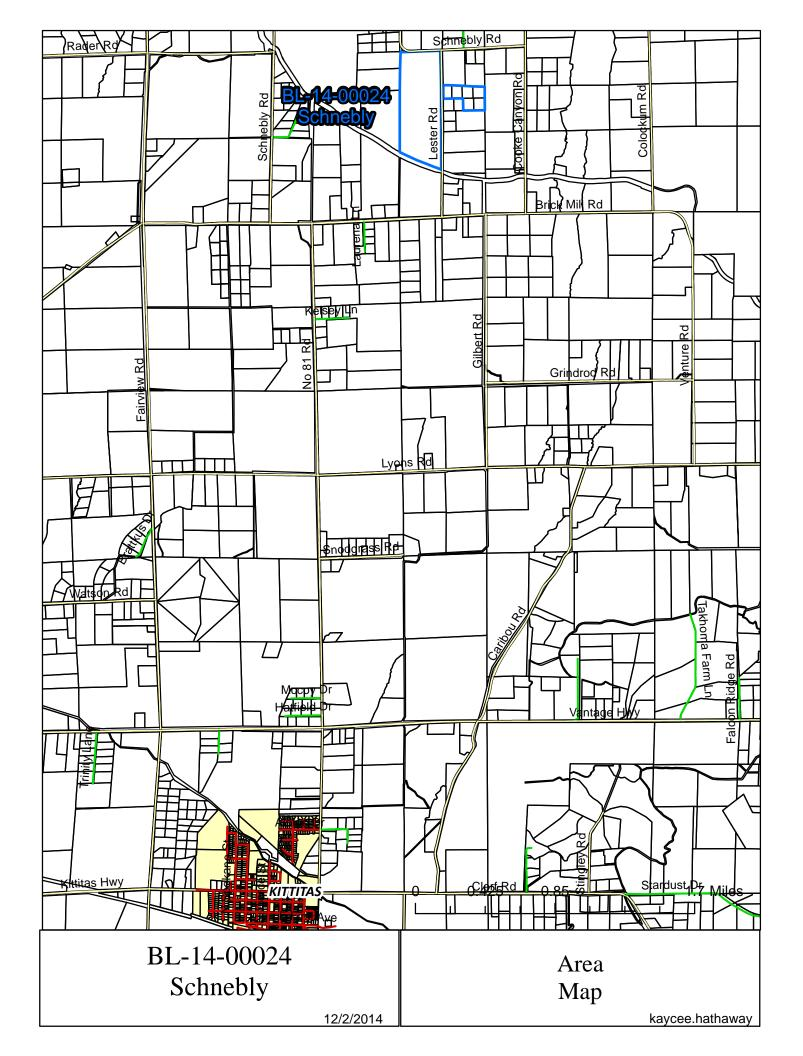
Does the project parcel abut a DOT road?				
If so, which one?				
Does the project parcel abut a Forest Service road? ☐ Yes ✓ No				
If so, which one?				
Does the project parcel intersect an Airport overlay zone ? $\square$ Yes	lo			
If so, which Zone is it in?				
Does the project parcel intersect a BPA right of way or line? $\Box$ Yes	lo			
If so, which one?				
Is the project parcel in or near a Mineral Resource Land? Yes No				
If so, which one? KC, Schnebly Pit #50228 DNR #10151				
Is the project parcel in or near a DNR Landslide area? ☐ Yes ✓ No				
If so, which one?				
Is the project parcel in or near a Coal Mine area?  ☐ Yes  ✓ No				
What is the Seismic Designation?				
Does the Project Application have a Title Report Attached?				
Does the Project Application have a Recorded Survey Attached? $\Box$				
Have the Current Years Taxes been paid? $\Box$				











### **Kaycee Hathaway**

From: Cruse & Associates <cruseandassoc@kvalley.com>

Sent: Tuesday, December 02, 2014 8:25 AM

**To:** Kaycee Hathaway

**Subject:** Re: BL-14-00024 Schnebly **Attachments:** Schneb BLA App.pdf

I wrote the incorrect section down. All parcels should start with 18-19-13000. Please review and see if that matches the exhibits better.

Sorry for the confusion, Chris Cruse P.L.S. Cruse and Associates 217 East 4th Ave. P.O. Box 959 Ellensburg, WA 98926 (509) 962-8242 Office (509) 962-8238 Fax cruseandassoc@kvalley.com

From: Kaycee Hathaway

Sent: Tuesday, December 02, 2014 8:13 AM

**To:** <a href="mailto:cruseandassoc@kvalley.com">cruseandassoc@kvalley.com</a> **Subject:** BL-14-00024 Schnebly

Hello,

Here is the application that was turned in and the site plans. 18-19-35000-0003 is a legal lot, but all of the others are not!

Thank you,

Kaycee K Hathaway
Kittitas County
Community Development Services/ Planner I

Phone: (509) 962-7079

Email: kaycee.hathaway@co.kittitas.wa.us

Notice: All email sent to this address will be received by the Kittitas County email system and may be subject to public disclosure under Chapter 42.56 RCW and to archiving and review.

message id: 38eb45916c6dcbdac24bb8719d004a14

No virus found in this message.

Checked by AVG - www.avg.com

Version: 2012.0.2249 / Virus Database: 4189/8166 - Release Date: 12/02/14

	8.	Existing and Proposed Lot Inform	ation			
		Original Parcel Number(s) & Acreag (I parcel number per line)	ee	New Acreage (Survey Vol	, Pg)	
All are	-	-0035 101	r. (01 A_	-16.61 AL		
18-17-35	<b>550</b>	_ 0005 3	, 4			
18-19-13	5000	-0036 thru 0040	304		عارعار	
		APPLICANT IS: OWNER	PURCHASE	RI.E	SSEE	OTHER
			AUTHORI	ZATION		
		Application is hereby made for powith the information contained information is true, complete, as proposed activities. I hereby graabove-described location to inspect	in this application.  Indicate accurate. I furt  Int to the agencies	and that to the b her certify that I to which this app	est of my knowle possess the author lication is made, to	dge and belief such
NOTIC parcel i		: Kittitas County does not guarantee a buildable site, legal access, available water or septic areas, for ceiving approval for a Boundary Line Adjustment.				
	<u>All c</u> agen	orrespondence and notices will be t or contact person, as applicable	transmitted to the	Land Owner of Re	ecord and capies se	nt to the authorized
	Signatur	c of Authorized Agent:		Signature of Land	Owner of Record	1
	(REQUII	RED if indicated on application)		Required for appli	ication submittal):	
x.C		Is (Sure (date)		and about the second		(date) 11/17/14
	THIS FO	RM MUST BE SIGNED BY COM	MUNITY DEVELO	PMENT SERVICES	S AND THE TREA	SURER'S OFFICE
		PRIOR TO S	UBMITTAL TO TH	E ASSESSOR'S O	FFICE.	Section Control of the Control of th
			TREASURER'S OF	FICE REVIEW		
	Tax Starus		By:		Date	
	( ) T	COMMUN	ITY DEVELOPMEN f Kittitas County Co	r Services Rev	IEW ).	
		eed Recording Vol Page				No
		olit Date:			ict:	
		inary Approval Date:				
		pproved Data:				

# RECEIVED



## KITTITAS COUNTY COMMUNITY DEVELOPMENT SERVICES

411 N. Ruby St., Suite 2, Ellensburg, WA 98926

KITTITAS COUNTY

CDS@CO.KITTITAS.WA.US Office (509) 962-7506 Fax (509) 962-7682

DATE STAMP IN BOX

"Building Partnerships - Building Communities"

CDS

## **BOUNDARY LINE ADJUSTMENT**

(Adjustment of lot lines resulting in no new lots, as defined by KCC 16.08.055)

NOTE: If this Boundary Line Adjustment is between multiple property owners, seek legal advice for conveyance of property. This form does not legally convey property.

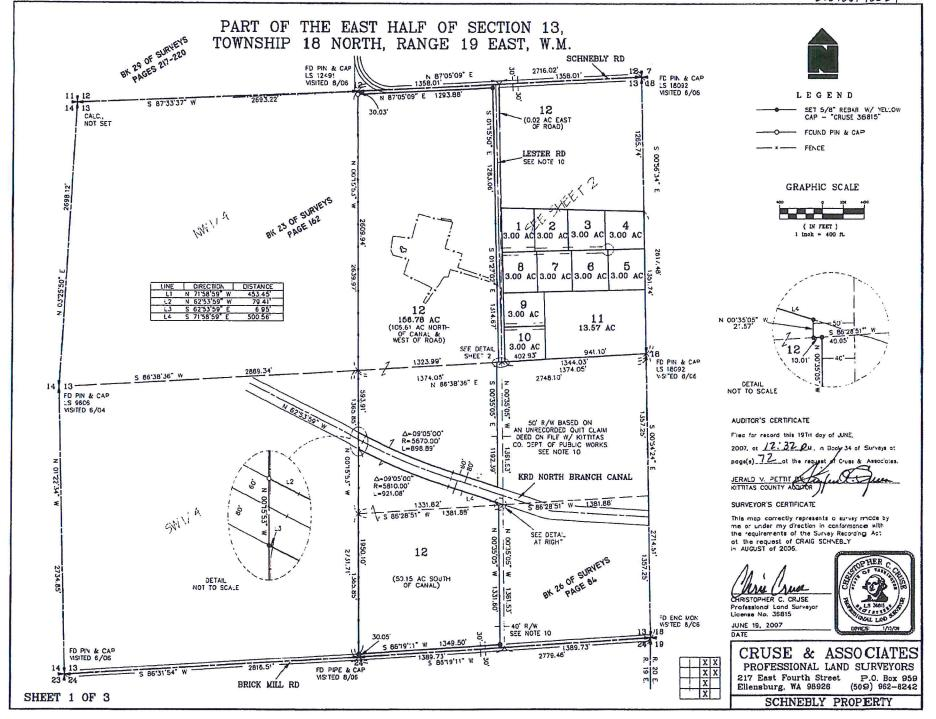
Please type or print clearly in ink. Attach additional sheets as necessary. Pursuant to KCC 15A.03.040, a complete application is determined within 28 days of receipt of the application submittal packet and fee. The following items must be attached to the application packet.

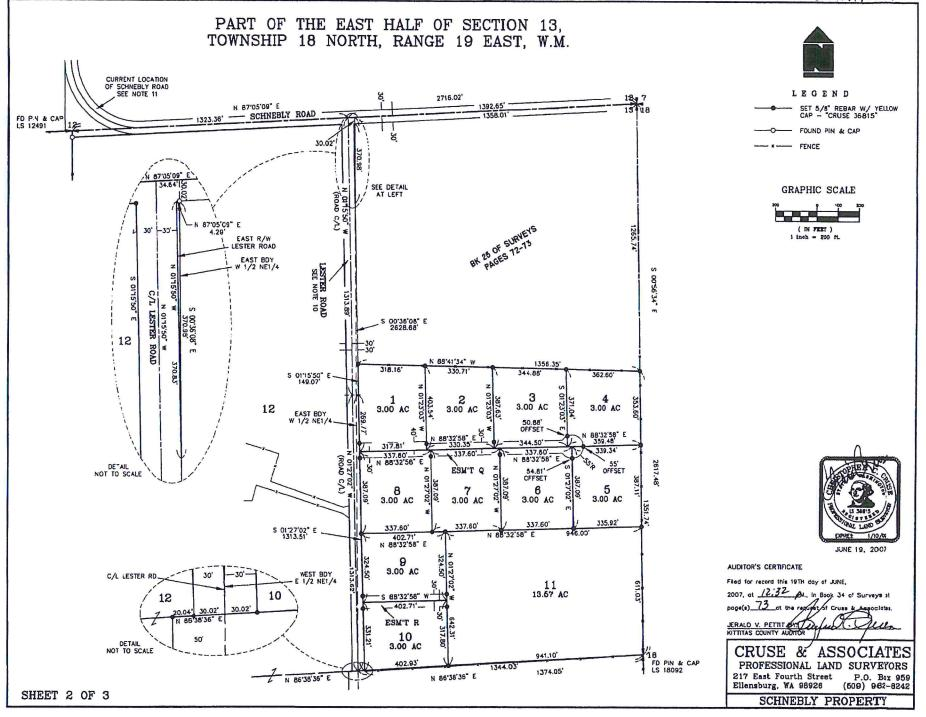
## REQUIRED ATTACHMENTS

	separate application must be filed for <u>each</u> boundary line adjustment request.  Unified Site Plan of existing lot lines and proposed lot lines with distances of all existing structures, access points, well heads and septic drainfields.  Signatures of all property owners.  Narrative project description (include as attachment): Please include at minimum the following information in your description; describe project size legation, water guardly sources dispared and all prolifetime for the second of the project size legation.			
	description: describe project size, location, water supply, sewage disposal and all qualitative features of the proposal; include every element of the proposal in the description.  For <u>preliminary approval</u> , please submit a sketch containing the following elements.			
	<ol> <li>Identify the boundary of the segregation:         <ul> <li>a. The boundary lines and dimensions</li> <li>b. Sub-Parcel identification (i.e. Parcels A, B, C or Lots 1, 2, 3, etc.)</li> </ul> </li> <li>Show all existing buildings, well heads and drain fields and indicate their distances from the original exterior property lines AND from the proposed property lines. If you have a copy of an original survey, please attach. A new survey will not be needed until preliminary approval has been granted.</li> </ol>			
	<ol> <li>Provide legal descriptions for each proposed tax parcel and identify by letter or number use on the map.</li> <li>Example: Parcel</li> </ol>			
<ul> <li>4. A - The North 75 feet of the West 400 feet of the Southwest quarter of the Southwest quarter of the Southwest quarter of Section 02; Township 20 North; Range 16 East; W.M.; Except the West 30 feet thereof for roads.</li> <li>For final approval (not required for initial application): Legal descriptions of the proposed lots, or a recorded survey.</li> </ul>				
\$225.00 Kittitas County Community Development Services (KCCDS) \$90.00 Kittitas County Department of Public Works \$65.00 Kittitas County Fire Marshal \$215.00 Kittitas County Public Health Department Environmental Health \$595.00 Total fees due for this application (One check made payable to KCCDS)				
FOR STAFF USE ONLY				
Applic	ation Received By (CDS Staff Signature):  DATE:  DATE:  KITTIAS CO.  CDS			

		An original survey of the parcels until after prelim	e current lot lines. (Please do not submit a new survey of the proposed adjusted or new inary approval has been issued.)
		Assessor COMPAS Info	rmation about the parcels.
			GENERAL APPLICATION INFORMATION
1.		Name, mailing address Landowner(s) signature(	and day phone of land owner(s) of record: s) required on application form
		Name:	Margaret C Schoolbly % Crain School
		Mailing Address:	2570 Sumeriu Ro
		City/State/ZIP:	Ellensburg WA 98926
		Day Time Phone:	607-9545
		Email Address:	toalloon bar a elliel net
2.	,	Name, mailing address a If an authorized agent is i	and day phone of authorized agent, if different from landowner of record:  Indicated, then the authorized agent is signature is required for application submittal.
	į	Agent Name:	Chris Cruse
	1	Mailing Address:	PO 30, 959
	(	City/State/ZIP:	Ellersterrer WA 989ZG
	1	Day Time Phone:	962-8342
	I	Email Address:	Cruseand associal Kvalleycon
3.	Ţ	Name, mailing address and figure of the different than land owner	ad day phone of other contact person  r or authorized agent.
	N	Name:	
	N	Mailing Address:	
	C	City/State/ZIP:	
	D	ay Time Phone:	
	E	mail Address:	
4.	St	treet address of property	:
	A	ddress:	lester Ed
	Ci	ty/State/ZIP:	Ellensione
5.	Le	egal description of prope	rty (attach additional sheets as necessary): 2n of Lot 12 in Book 34 of Surveys of Pages 72-4
6.	Pr	operty size: Z4.63	(acres)
7.	La	nd Use Information: Zo	ning: 16.20 Comp Plan Land Use Designation: Rusa - Working

8.	Existing and Proposed Lot Information				
	Original Parcel Number(s) & Acreage (1 parcel number per line)	New Acreage (Survey Vol, Pg)			
All are 18-19.35000	-0035 106.61 AL	-16.61 AL			
18-19-35000	T 0003 3 AL	20			
	-0036 thru 0040 3 Acis	20,20,6,6,6			
	APPLICANT IS:OWNERPURCHAS	SERLESSEEOTHER			
9.	Application is hereby made for permit(s) to authori with the information contained in this application information is true, complete, and accurate. I full formation is true, complete, and accurate.	ZZATION  ze the activities described herein. I certify that I am familiar in, and that to the best of my knowledge and belief such arther certify that I possess the authority to undertake the est to which this application is made, the right to enter the d or completed work.			
NOTICI parcel re	E: Kittitas County does not guarantee a buildal eceiving approval for a Boundary Line Adjustme	ole site, legal access, available water or septic areas, for			
All c agen	All correspondence and notices will be transmitted to the Land Owner of Record and copies sent to the authorized agent or contact person, as applicable.				
Signatur	e of Authorized Agent:	Signature of Land Owner of Record			
(REQUI	RED if indicated on application)	(Required for application submittal):			
x	Mus (date) 10/21/2014	x Crant - Salnolly (date) 11/17/14			
THIS FO	RM MUST BE SIGNED BY COMMUNITY DEVEL	OPMENT SERVICES AND THE TREASURER'S OFFICE			
	PRIOR TO SUBMITTAL TO T	HE ASSESSOR'S OFFICE.			
	TREASURER'S O	PFFICE REVIEW			
Tax Status	By:	Date:			
( ) T	COMMUNITY DEVELOPME his BLA meets the requirements of Kittitas County (	NT SERVICES REVIEW Code (Ch. 16.08.055).			
D	eed Recording Vol Page Date	**Survey Required: Yes No			
Card :	13	Parcel Creation Date:			
Last Sp	plit Date:	Current Zoning District:			
	inary Approval Date:	Ву:			
Final A	Approval Date:	Ву:			





## PART OF THE EAST HALF OF SECTION 13, TOWNSHIP 18 NORTH, RANGE 19 EAST, W.M.

I. THIS SURVEY WAS PERFORMED USING A TOPCON GTS SERIES TOTAL STATION. THE CONTROLLING VOYUMENTS AND PROPERTY CORNERS SHOWN FEREN WERE LOCATED, STANED AND CHECKED FROM A CLOSED FIELD TRAVERSE IN EXCESS OF 1 10,000 LINEAR CLOSERE AFFER AZIMUTH ADJUSTMENT.

2. THIS SURVEY MAY NOT SHOW ALL EASEMENTS OR IMPROVEMENTS WHICH VAY FERTAN TO THIS EXCELETING

3. ACCORDING TO KITTIAS RECLAMATION DISTRICT (KRD) RECORDS, PARCEL 12 HAS SO IRRIGABLE ACRES PARCELS : THROUGH 11, INCLUSIVE, HAVE NO IRRIGABLE ACREAGE, KRD WATER MAY DNLY BE APPLIED TO IRRIGABLE ACREAGE.

4. FULL PAYMENT OF ANNUAL KRD ASSESSMENT IS REQUIRED REGARDLESS OF THE USE OR NON-USE OF WATER BY THE

5. THE LANDOWNERS MUST PROMDE FOR THE APPOINTMENT OF DNE WATER MASTER FOR EACH TURKOUT, WHO SHALL BE RESPONSIBLE FOR CROERING WATER FOR THE ENTIRE PROPERTY. THE WATER MASTER WILL BE RESPONSIBLE FOR KEEPING WATER USE RECORDS FOR EACH LOT KRO WILL ONLY BE RESPONSIBLE FOR KEEPING RECORDS ON THE TOTAL WATER ORDERED AT THE KRO TURNOUT.

6. KRD OPERATIONS AND MAINTENANCE ROADS ARE FOR DISTRICT USE ONLY RESIDENTIAL AND RECREATIONAL USE S

7. KRD IS ONLY RESPONSIBLE FOR DELIVERY OF WATER TO THE HIGHEST FEASIBLE POINT IN EACH 160 ACRE UNIT OR DESIGNATED TURNOUT. THE KRD IS NOT RESPONSIBLE FOR WATER DELIVERY LOSS (SEEPASE ELAPOPATION, ETC.) BELOW THE DES GNATED TURNOUT.

8. AN IRRIGATION EASEMENT TO FEET N WOTH IS RESERVED ALONG ALL LOT LINES. THE TO FOOT EASEMENT SHALL ABUT THE EXTERICAL PROPERTY BOUNDARY AND SHALL BE DIVIDED 5 FEET ON EACH SIDE OF INTERIOR LOT LINES.

9. KITITAS COUNTY MILL NOT ACCEPT PRIVATE ROADS FOR MANTENANCE AS PLBLIC STREETS OR ROADS LINIAL SUCH STREETS OR ROADS ARE BROUGHT INTO CONFORMANCE WITH CURRENT COUNTY ROAD STANDARDS THIS REQUIREMENT MILL INCLUDE THE HARD SURFACE PAYING OF ANY STREET OR ROAD STRAEDE CRIGARYALT WITH GRAFEL

10. THE RIGHT OF WAY OF LESTER ROAD WAS ORIGINALLY ESTABLISHED IN 1882 AS THE VESSERLY ROAD I BASED THE 40 FOOT RIGHT OF WAY IN THE SWIT/A OR SHIT OF WAY IN THE SWIT/A STATED 77/7/68, ON FILE WITH WITHAS COUNTY DEFT OF PUBLIC WORKS THE 60 FOOT PIGHT OF WAY IN THE NEIT/A S BASED ON BOOK 25 OF SURVEYS, PAGES 72-73 AND THE PHYSICAL LOCATON.

11. THE RIGHT OF WAY OF SCHNEBLY ROAD IS BASED ON BOOK 25 OF SURVEYS, PACES 72-73 AND FLANS ON FLE WITH THE DEFT OF PUBLIC WORKS THE PLANS AND DOQUMENTS ON FILE WITH KITTAS CO DEPT OF PUBLIC ADRISD ON NOT CLEARLY IDENTIFY WHAT, FIANY, PORTION OF SCHNEBLY ROAD RIGHT OF WAY HAS BEEN VACAMED.

12. FOR SECTICA SUBDIVISION, CORNER OCCUVENTATION, BASIS OF BEARINGS AND ACCITICAGE INFORMATION. SEE BOOK 29 OF SURVEYS, PAGES 217-220.

13. THE PURPOSE OF THIS SURVEY IS TO COMPLETE A SEGREGATION AND BOUNDARY LINE ADJUSTMENT APPLICATION SUBMITTED 4/12/2004 AND IS EXEMPT FROM THE KITTAS COUNTY SUBDIVISION CODE LINDER CHAP (6.04.2201) AND (5) AND (5 EXEMPT FROM KITHINAS COUNTY ROAD CODE LINDER CHAP (2.20.23)

### LEGAL DESCRIPTONS

ORIGINA\_ PARCE\_S - AFYS 274297 & 200011060010

PARCEL 1 OF THAT CERTAIN SURVEY AS RECORDED LIVE 19, 2007 IN BOCK 34 OF SURVEYS AT PAGES 72-74 UNDER AUDITOR'S FILE NO. 20070619 D221. RECORDS OF KITHTAS COUNTY, WASHINGTON, BEING A PORTON OF THE NORTHERST OLDRITED OF SECTION 13. TONYSHIP 18 HORTH, RANGE 19 EAST AM, IN THE COUNTY OF KITHTAS, STATE OF WASHINGTON.

PARCEL 2 OF THAT CERTAIN SURVEY AS RECORDED LINE 19, 2007 IN BOOK 34 OF SURVEYS AT PAGES 72 - 74 UNDER ALDITORS FILE NO. 20070619 2021 RECORDS OF MITHIAS COLUMY, ASSIMICTOR, BE NO A PORTION OF THE MORNINGST COLUMY OF SECTION 13. TOWNSHIP IS NOTICE, RAIGE 19 EAST, WAY, IN THE COLUMY OF KITT TAS STATE OF WASHINGTON.

### PARCEL 3

PARCEL 3 OF THAT CERTAIN SURVEY AS RECORDED JUNE 19, 2007 IN BOOK 34 OF SURVEYS AT PAGES 72-74 UNDER AUDITOR'S FILE NO. 20070519,002.1 .. RECORDS OF KITTITAS COUNTY, WAS NOTON, BEND A PORTON OF THE NORTHEAST CUARTER OF SECTION 13, TOWNSHIP 18 NORTH, RANGE 19 EAST WM., NOTHE COUNTY OF KITTITAS, STATE

### PARCEL 4

PARCEL 4 OF THAT CERTAIN SURVEY AS RECORDED JUNE 19, 2007 IN BOOK 34 OF SURVEYS AT PAGES 12 - 74 UNDER AUDITOR'S FLE NO. 20070619 00 201, RECORDS OF KITTAS COUNTY, WASHINGTON, BEIND A PORTON OF THE NORTHEAST GUARTER OF SECTION 13, TOWNSHIP 18 NORTH, RANGE 19 EAST, WIM. IN THE COUNTY OF KITTAS, STATE

### SHEET 3 OF 3

LEGAL DESCRIPTIONS (CONT.)

#### FARCE\_ 5

FARCE 5 OF THAT CERTAN SLENCE AS RECORDED JUNE 19, 2007 IN BOOK 34 OF SURVEYS AT PAGES 72 - 74 LYDER ADD TOR'S FLENCE 2007-25 90-24 RECORDED OF KITLING COUNTY, WASHINGTON, BEYND A PORTION OF THE NEED BOOK TORS OF SECTION 13, TOWNSHIP IS NORTH, RANGE 19 EAST, W.M., IN THE COUNTY OF RITTING STATE

#### FARCE. 5

PARCEL 6 OF THE CERTA'S SPACE AS REPORDED JUNE 19, 2007 IN BOOK 34 OF SURVEYS AT PAGES 72 - 744 LINDER AUG TOR'S FIE NO. 2007/05/9 02.25. RECORDS OF KITTAS COUNTY, WASHINGTON, BEING A PORTION OF THE ACCUMENT OF A COUNTY OF THE COUNTY OF KITTAS STATE OF WASH NOTON

#### PARCE. 7

PARCE, 7 OF THAT CERTAIN SURVEY AS RECORDED JUNE 19, 2007 IN BOOK 34 OF SURVEYS AT PAGES 72-74 UNDER AUDITOR'S FLE NO, 20070819 2021 ... RECORDS OF KITTAS COUNTY, WASHINGTON; BEING A PORTION OF THE NORTHEAST QUARTER OF SECTION 13, TOWNSHIP 18 NORTH, RANGE 19 EAST W.M., IN THE COUNTY OF KITTAS, STATE OF WASHINGTON.

#### PAPCE\_ 8

PARCE. B OF THAT CERTAN SURVEY AS RECORDED JUNE 19, 2007 IN BOOM 34 OF SURVEYS AT PAGES  $12 \cdot 74$  UNDER AUDITOR'S FILE NO 2007/9819 00 24. RECORDS OF KITHTAS COUNTY, WASHINGTON, BEING A PORTION OF THE NORTHEAST QUARTER OF SECTION 13, TOWNSHIP 18 NORTH, RANGE 19 EAST, W.M., IN THE COUNTY OF KITHTAS STATE OF WASHINGTON

#### PARTE. C

PARCEL S OF THAT CERTAIN SURVEY AS RECORDED JUNE 19, 2007 IN BOOK 34 OF SURVEYS AT PAGES 72-74 UNDER ALDITOR'S FILE NO 20070619 0024. RECORDS OF KITHEAS COUNTY, WASHINGTON, BEING A PORTION OF THE NORTHEAST QUARTER OF SECTION 13, TOWNSHIP 18 NORTH RANGE 19 EAST, WAM, IN THE COUNTY OF KITHEAST STATE OF WASHINGTON.

#### PARCEL 13

PARCEL 13 OF THAT CERTAIN SURVEY AS RECORDED JUNE 19, 2307 IN BOOK 34 OF SURVEYS AT PAGES 72 - 74. UNDER AUG OR'S FILE NO 200705'S \$2024T. RECORDS OF KITTAS COUNTY, WARANCON, BERGA PORTION OF THE AUGUST AS THE COUNTY OF KITTAS STATE. CT WASH NGTON

FARCE. IT OF THAT CEPTAN SURVEY AS RECORDED DARE 19, 2007 IN BOOK 34 OF SURVEYS AT PAGES 72.74 UNDER AUD TOR'S FILE NO. 20070619 02.24 LIL RECORDS OF KITLTAS COUNTY, WASHINGTON, BEING A POSTION OF THE NOT HEAST QUARTER OF SECTON 13. TOWNSHIP 15 NORTH, RANGE 19 EAST, W.M., IN THE COUNTY OF KITLTAS, STATE

### FARCE\_ 'Z

PARCEL 12 OF THAT CERTAN SURVEY AS RECORDED JUNE 19, 2007 IN BOOK 34 OF SURVEYS AT PAGES 72-74. UNDER ALDITOR'S FILE NO. 20070519 D024. RECORDS OF KITITAS COUNTY, WASHINGTON; BEING A PORTION OF THE NORTHEAST AND SOUTHEAST QUARTERS OF SECTION 13, TOWISHIP 18 NORTH RANGE 19 EAST, W.M., IN THE COUNTY OF KITITAS, STATE OF WASHINGTON.

### EASEMENT O

EASEMENT Q AS DELNEATED ON THAT CERTAIN SURVEY RECORDED JUNE 19, 2007 IN BOOK 34 OF SURVEYS AT PAGES TELL JUNGER AUDITOR'S FLEING. 2007619-00241. RECORDS OF MITHIAS COUNTY, WASHINGTON, BEING ACROSS A PORTION OF THE NORTHEAST CLAFTER OF SECTION 13, TOWNSHIP 18 NORTH, RANGE 19 EAST, W.W., IN THE COUNTY OF KITIAS, STATE OF WASHINGTON, AFFECTING PARCELS 1, 2, 3, 4, 5, 6, 7 AND 8 OF SAD SURVEY

EASEMENT, AS DEUNEATED ON THAT CERTAIN SURVEY RECORDED JUNE 19, 2007 IN BOOK 34 OF SURVEYS AT PAGES  $\frac{1}{1}\frac{1}{1}\frac{1}{1}$  under Aud Tor's file no. 20070619  $\frac{1}{1}\frac{1}{1}\frac{1}{1}$  enders of Kittias county, washington, being across a porton, for the northeast quarter of section 13, township 18 north, range 19 east, w.m. in the county of Kittias, state of washington; affecting parceus 9 and 10 of said survey



AUDITOR'S CERTIFICATE

F'et for record th's '9"m ca, of JUNE. 2007, at 12: 32 PM . In Book 34 of Surveys CT page(s) 1" of the recess of Course Associates

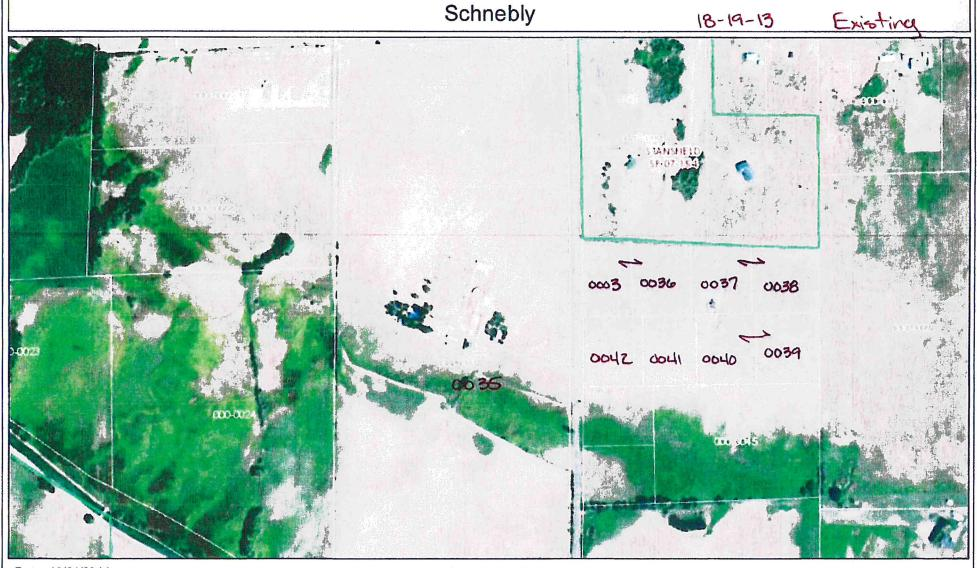
ERALD V. PETTIT BY Frequent Justin

CRUSE & ASSOCIATES PROFESSIONAL LAND SURVEYORS 217 East Fourth Street P.O. Box 959

Ellensburg, WA 98926

SCHNEBLY PROPERTY

(509) 982-8242



Date: 10/21/2014

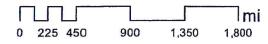
### Disclaimer:


Kittitas County makes every effort to produce and publish the most current and accurate information possible. No warranties, expressed or implied, are provided for the data, its use, or its interpretation. Kittitas County does not guarantee the accuracy of the material contained herein and is not responsible for any use, misuse or representations by others regarding this information or its derivatives.

1 inch = 752 feet Relative Scale 1:9,028











## KITTITAS COUNTY PERMIT CENTER 411 N. RUBY STREET, ELLENSBURG, WA 98926

**RECEIPT NO.:** 

00023755

COMMUNITY DEVELOPMENT SERVICES

(509) 962-7506

PUBLIC HEALTH DEPARTMENT (509) 962-7698

DEPARTMENT OF PUBLIC WORKS

(509) 962-7523

Account name:

016729

Date: 11/17/2014

Applicant:

CRAIG SCHNEBLY

Type:

check

# 1239

Permit Number	Fee Description	Amount
BL-14-00024	BOUNDARY LINE ADJUSTMENT MAJOR	225.00
BL-14-00024	BLA MAJOR FM FEE	65.00
BL-14-00024	PUBLIC WORKS BLA	90.00
BL-14-00024	ENVIRONMENTAL HEALTH BLA	215.00
	Total:	595.00